
Institute of Archaeology and Ethnology Polish Academy of Sciences



Archaeologia Polona vol. 58: 2020

Special theme:
PREHISTORY OF NORTH-EAST AFRICA
Volume dedicated to Prof. Michał Kobusiewicz
on his 80th birthday

Archaeologia Polona

Volume 58 : 2020

Editor: DAGMARA H. WERRA **Associate Editor** MARZENA WOŹNY

International Advisory

Prof. PETER BOGUCKI - Princeton University, USA

Board:

Prof. MARTIN GOJDA – University of Western Bohemia, Pilsen, Czech Republic Prof. ANTHONY HARDING - University of Exeter, Great Britain

Prof. MARIA IACOVOU – University of Cyprus, Nicosia, Cyprus Prof. CAROLA METZNER-NEBELSICK – University of Munich, Germany

Prof. BJØRNAR OLSEN – University of Tromsø, Norway Prof. GUIDO VANNINI – University of Florence, Italy

PRZEMYSŁAW BOBROWSKI AND MIROSŁAW MASOJĆ Editors of the volume:

PAUL BARFORD Linguistic consultation:

Cover illustration: MACIEJ JÓRDECZKA

Reviewers: Mirosław Furmanek (Wroclaw), Elena Garcea (Cassino), Maria Gatto

> (Leicester), Bolesław Ginter (Cracow), Tomasz Herbich (Warsaw), Karla Kroeper (Berlin), Alice Leplongeon (Leuven), Maria Kaczmarek (Poznan), Andrea Manzo (Naples), Arkadiusz Marciniak (Poznan), Henryk Paner (Gdansk), Tomasz Płonka (Wroclaw), Włodzimierz Rączkowski (Poznan), Andrzej Rozwadowski (Poznan), Jiří Svoboda (Brno), Philip Van Peer

(Leuven), András Zboray (Budapest).

Editorial office: Institute of Archaeology and Ethnology

> POLISH ACADEMY OF SCIENCES, 00-140 Warsaw; Al. Solidarności 105

Tel. (4822) 6202881 ext. 154; Fax. (4822) 624 01 00 E-mail: archaeologiapolona@iaepan.edu.pl Website: http://journals.iaepan.pl/apolona

DOI: 10.23858/APa

DOI: 10.23858/APa58.2020

Archaeologia Polona Copyright © 2020 by Institute of Archaeology and Ethnology Polish Academy of Sciences. All articles in this volume are published in an open access under the CC BY 4.0 license (https://creativecommons.org/licenses/by/4.0/).

> PUBLISHED BY THE INSTITUTE OF ARCHAEOLOGY AND ETHNOLOGY POLISH ACADEMY OF SCIENCES, WARSAW, POLAND

DOBRY SKŁAD Marta Duda Typeset: Printed and bound by PARTNER POLIGRAFIA, Białystok

Editorial

The current, 58th volume of Archaeologia Polona with the special theme – The Prehistory of North-East Africa is devoted to Professor Michał Kobusiewicz on the occasion of the 80th anniversary of his birth. Being aware of Michal's many significant research achievements, we would like through this collection of contributions to especially honour the African chapter of his scientific life. Although he has been engaged in activities in several African countries, over most of this period, his main areas of research were Egypt and Sudan. The Polish contribution to research on the prehistory of NE Africa has a long tradition. This goes back at least to the launch and initial projects of the Combined Prehistoric Expedition (CPE) in Egyptian and Sudanese Nubia in the early 1960s (Wendorf 1965). Michał Kobusiewicz was part of the first wave of Polish prehistorians contributing to the work of the CPE, joining the expedition in 1967. Since then, he has taken part in several dozen African missions resulting in abundant publications greatly increasing knowledge about the past of NE Africa. We may for example mention the articles in Science (Wendorf et al., 1976; 1984) or the monograph The Production, Use and Importance of Flint Tools in the Archaic Period and the Old Kingdom of Egypt (Kobusiewicz 2015). A detailed account of the African activities and publications of Michał Kobusiewicz are given in the initial chapters of this volume, the first by Romuald Schild - The African Chapter in the Scientific Life of Professor Michał Kobusiewicz and the second, compiled by Przemysław Bobrowski - African Research of Michał Kobusiewicz: Calendar and Bibliography. Judging by this presentation of the geographical and chronological scope of interests and scientific results, it would perhaps not be an exaggeration to suggest that Michał Kobusiewicz, may justifiably be considered as one of the few individuals that could be considered as a colossus of African archaeology. Fred Wendorf, in his Desert Days, describing a field school for Egyptian inspectors writes that Michał was: "regarded as a great teacher and knew more about lithic typology than anyone in the camp, except possibly Schild" (Wendorf 2008: 272).

The papers in this volume honouring Michał Kobusiewicz have been written by his friends, colleagues, acquaintances and also by former students and present collaborators. All consider the archaeology of NE Africa with the same broad chronological and thematic scope as the interests of Professor Kobusiewicz.

The first four papers consider the oldest episodes of hominin presence in NE Africa. Mirosław Masojć and colleagues in their paper *Acheulean Bifaces from Khor Shambat, Omdurman (Sudan), Comparative Studies in the Nubian Context* discuss a recently discovered Palaeolithic assemblage from Omdurman and its statistical comparison with

several other Acheulean sites. The second paper, The Middle Palaeolithic Assemblage with Bahari Technique from Site 21b in Deir el-Bahari (Western Thebes), Upper Egypt by Barbara Drobniewicz and Bolesław Ginter presents interesting knapping technique observed in the Egyptian Palaeolithic assemblage from Deir el-Bahari. Marta Osypińska and colleagues focus on the *The PalaeoAffad Project and the Prehistory of the Middle Nile*. The last article in this group, by Donatella Usai, *The Qadan, the Jebel Sahaba Cemetery* and the Lithic Collection, reassesses the chronology and affiliation of the world-famous Sudanese cemetery with the oldest evidence of warfare.

The second group of contributions consider Mesolithic and Neolithic societies both from Egypt and Sudan in the form of a site reports, geophysical surveys and a synthetic papers. Lenka Varadzinová and Ladislav Varadzin report on The First Notes on the Second Khartoum Mesolithic Cemetery at Jebel Sabaloka (Sudan). Another Mesolithic and Neolithic cemetery from Omdurman, Sudan is presented by Maciej Jórdeczka and colleagues in the next paper, Neolithic Inhabitants of Khor Shambat 1, Sudan. The third paper in this group, Comparison of Different Gouge Collections from Central Sudan by Katarína Kapustka and Małgorzata Winiarska-Kabacińska, involves technological and functional analysis of Neolithic gouges from Sudanese collections. An important Neolithic sites in the Egyptian Desert is discussed by Jacek Kabaciński and a group of co-authors and by Przemysław Bobrowski and colleagues in the next two papers, Towards Understanding the Late Neolithic of the Egyptian Western Desert: Gebel Ramlah, Site E-16-02 and The Early Holocene Archaeological Evidence (Site E-05-1) in Bargat El-Shab (Western Desert Egypt). It must be said that geophysical surveys have been very rarely undertaken on prehistoric NE African sites, but one is reported by Fabian Welc and Przemysław Bobrowski from the area of Bargat El-Shab in the paper titled: Results of Geophysical Survey in Bargat El-Shab in Southern Egypt. Insight into the Early Holocene Settlement Pattern of the El Nabta/Al Jerar Interphase. The last paper in this group, Recent Research on Neolithic and Predynastic Development in the Egyptian Nile Valley by Agnieszka Mączyńska, is an important review of the recent results of studies concerning the origins of the Neolithic in Northeastern Africa.

The next group, of two papers, considers the later prehistory of the area. The first of them, A few Remarks about Cosmetic Palettes from Tell el-Farkha by Krzysztof Ciałowicz discusses an aspect of this important site in the Nile delta. The second paper, Flints from the Road: on the Significance of two Enigmatic Stone Tools Found along the Darb el-Tawil written by Heiko Riemer and Karin Kindermann, discusses the phenomenon of the interpretation of surface lithic finds and the issue of knapped stone artefacts being produced and used in the period after the Stone Age in Africa.

Rock art, one of the beloved subjects of Michał Kobusiewicz's research, is the theme of the fourth and last group of papers in this volume. Friederike Jesse presents her observations from the Sudanese site Zolat el Hammad in the paper titled: Rock Art and Archaeology - a Short Visit to Zolat el Hammad, Northern Sudan and Paweł Lech Polkowski discusses rock art from Egyptian Dakhleh Oasis: Animal Hill - a Large Prehistoric Rock Art Site CO178 in the Central Dakhleh Oasis, Egypt.

We believe that the above listed contributions, in many cases based on or discussing the results of Michał Kobusiewicz's research, represent the range of his scientific involvement with Africa, and thus form a tribute to his work. These fifteen papers have been reviewed and improved by a group of international reviewers to whom we owe our gratitude. In alphabetical order the following reviewers were so kind to contribute to improving this volume: Mirosław Furmanek (Wroclaw), Elena Garcea (Cassino), Maria Gatto (Leicester), Bolesław Ginter (Cracow), Tomasz Herbich (Warsaw), Karla Kroeper (Berlin), Alice Leplongeon (Leuven), Maria Kaczmarek (Poznan), Andrea Manzo (Naples), Arkadiusz Marciniak (Poznan), Henryk Paner (Gdansk), Tomasz Płonka (Wrocław), Włodzimierz Rączkowski (Poznan), Andrzej Rozwadowski (Poznan), Jiří Svoboda (Brno), Philip Van Peer (Leuven), András Zboray (Budapest).

Finally, the editors would like to express our wish that this volume will reach a broad audience. It was a pleasure to edit and work on the volume to honour the Professor whom we not only respect as a scientist but also admire a lot as a person. On behalf of all the contributors to this volume, the authors and the reviewers, we would like to wish Michał many more successes and achievements in his ongoing work in Africa!

> Przemysław Bobrowski Mirosław Masojć

REFERENCES

- Kobusiewicz, M. 2015. The Production, Use and Importance of Flint Tools in the Archaic Period and the Old Kingdom of Egypt. Oxford.
- Wendorf, F. 1965. Contributions to the Prehistory of Nubia. Dallas, Texas, Fort Burgwin Research Center and Southern Methodist University Press.
- Wendorf, F. 2008. Desert Days: My Life As a Field Archaeologist. Dallas, Texas, Southern Methodist University Press.
- Wendorf, F., Schild, R., Close, A. E., Donahue, D. J., Jull, A. J. T., Zabel, T. H., Wieckowska, H., Kobusiewicz, M., Issawi, B. and el Hadidi, N. 1984. New radiocarbon dates on the cereals from Wadi Kubbaniya. Science 225(4662): 645-646.
- Wendorf, F., Schild, R., Said, R., Haynes, C. V., Gautier, A. and Kobusiewicz, M. 1976. The Prehistory of the Egyptian Sahara. Science 193(4248): 105-114.

CONTENTS

Editorial	Ι
SPECIAL THEME: PREHISTORY OF NORTH-EAST AFRICA VOLUME DEDICATED TO PROF. MICHAŁ KOBUSIEWICZ ON HIS 80th BIRTHDAY	
The African Chapter in the Scientific Life of Professor Michał Kobusiewicz **Romuald Schild***	9
African Research of Michał Kobusiewicz: Calendar and Bibliography	
Przemysław Bobrowski	17
Acheulean Bifaces from Khor Shambat, Omdurman (Sudan), Comparative Studies in the Nubian Context Mirosław Masojć, Amel Hassan Gismallah, Grzegorz Michalec, Andrzej Galaś	
and Maciej Jórdeczka The Middle Palaeolithic Assemblage with Bahari Technique from the Site 21b in Deir el-Bahari (Western Thebes), Upper Egypt	39
Barbara Drobniewicz and Bolesław Ginter	63
The PalaeoAffad Project and the Prehistory of the Middle Nile Marta Osypińska, Piotr Osypiński, Marek Chłodnicki, Michał Kuc, Paweł Wiktorowicz and Robert Ryndziewicz	70
The Qadan, the Jebel Sahaba Cemetery and the Lithic Collection **Donatella Usai***	
The First Notes on the Second Khartoum Mesolithic Cemetery at Jebel Sabaloka (Sudan) Lenka Varadzinová and Ladislav Varadzin	121
Neolithic Inhabitants of Khor Shambat 1, Sudan Maciej Jórdeczka, Łukasz Maurycy Stanaszek, Przemysław Bobrowski, Marek Chłodnicki and Iwona Sobkowiak-Tabaka	135

Comparison of Different Gouge Collections from Central Sudan Katarina Kapustka and Malgorzata Winiarska-Kabacińska
Towards Understanding the Late Neolithic of the Egyptian Western Desert: Gebel Ramlah, Site E-16-02 Jacek Kabaciński, Agnieszka Czekaj-Zastawny, Hebatallah A. A. Ibrahim and Jakub Mugaj 179
The Early Holocene Archaeological Evidence (Site E-05-1) in Bargat El-Shab (Western Desert Egypt) Przemysław Bobrowski, Maria Lityńska-Zając, Marta Osypińska and Maciej Jórdeczka 195
Results of Geophysical Survey in Bargat El-Shab in Southern Egypt. Insight into the Early Holocene Settlement Pattern of the El Nabta/Al Jerar Interphase Fabian Welc and Przemysław Bobrowski
Recent Research on Neolithic and Predynastic Development in the Egyptian Nile Valley **Agnieszka Mączyńska***
A few Remarks about Cosmetic Palettes from Tell el-Farkha **Krzysztof M. Cialowicz** 245
Flints from the Road: on the Significance of two Enigmatic Stone Tools Found along the Darb el-Tawil Heiko Riemer and Karin Kindermann
Rock Art and Archaeology – a Short Visit to Zolat el Hammad, Northern Sudan *Friederike Jesse** 275
Animal Hill – a Large Prehistoric Rock Art Site CO178 in the Central Dakhleh Oasis, Egypt Paweł Lech Polkowski
DISCUSSIONS AND CRITICISM
Green Saharas, Grey Markets: Commercial Exploitation of North African Prehistory, an Overview Paul M. Barford
BOOK REVIEWS
Iwona Sobkowiak-Tabaka, <i>Rozwój społeczności Federmesser na Nizinie Środkowoeuropejskiej</i> [The Development of Federmesser Communities on the Central European Plain], Warszawa 2017 (<i>Andrzej Wiśniewski</i>)




Photo: M. Jórdeczka Professor Michał Kobusiewicz at Meroe (Sudan, 2012)

Rock Art and Archaeology – a Short Visit to Zolat el Hammad, Northern Sudan

Friederike Jesse^a

The striking sandstone formation of Zolat el Hammad is located in the southern Libyan Desert, about halfway between the Middle Wadi Howar and El Atrun. The place has been known for its numerous rock engravings for more than a hundred years. Wild and domesticated animals as well as few human figures are depicted. Cattle engravings largely dominate, followed by giraffes and ostriches. In 1997 the first paintings were discovered in a small rock shelter. Very schematic bovids are drawn in red and white colour. However, even though it is one of the most remarkable rock art sites in this part of the Sahara, Zolat el Hammad has never been intensely studied. Observations on rock art and archaeology made during a short stay in 2001 are the basis for presenting an account of the area with the aim of encouraging further research on it.

KEY-WORDS: Northern Sudan, Libyan Desert, Zolat el Hammad, rock art, archaeology

INTRODUCTION

The striking rock formation of Zolat el Hammad, situated about halfway between the Middle Wadi Howar and El Atrun (Fig. 1:I), has been known for more than one hundred years. Under the name Zolat el Hammad, the sandstone formation discovered in 1907 by Capt. Coningham is already noted on the map sheet 1:250.000 "Jebel Rahib 44-K" from 1908 with the addition "Peculiar pillar-like boulders on N. E. side of Rocky Jebel" (Newbold 1924: 67, the quotation here; Kröpelin 1993: 59). The unusual forms of the sandstone pillars, some reminiscent of animals or human figures, are also referred to in the Arabic name of the site: "Zolat" means rocks or pebbles and "el Hammad" means the praiseworthy (Newbold 1924: 67). The rock art present in the approximately circular area with a diameter of *c*. 6 km was described only later (see "A short history of research"). However, Zolat el Hammad was always only afforded

⁴ University of Cologne, Institute of Prehistoric Archaeology, African Archaeology, Jennerstrasse 8, 50823 Köln; e-mail: friederike.jesse@uni-koeln.de; ORCID: 0000-0002-9653-5530

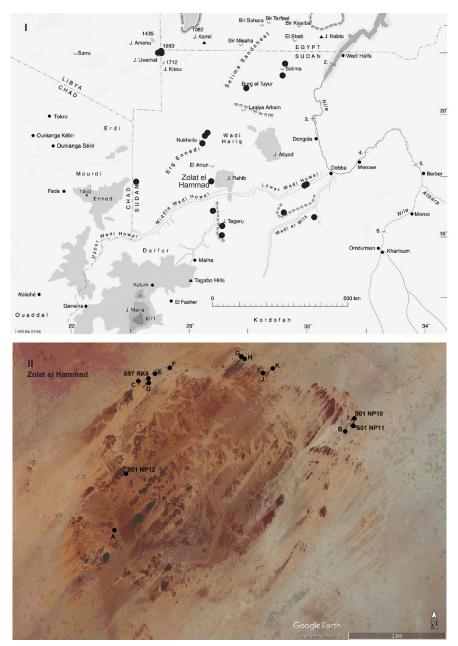


Fig. 1. I – Map of the southern Libyan desert showing the location of Zolat el Hammad and further rock art sites (Map Forschungsstelle Afrika); II - The area of Zolat el Hammad indicating the rock art sites (points A-K) and further archaeological observations (Base map Google Earth). Computer graphics: F. Jesse.

a short stop for numerous visitors – besides various research expeditions also various tourist groups. A systematic recording of the entire rock art site, already described by the first visitors as extraordinarily rich, has not yet taken place. There is little evidence of other archaeological remains, such as pottery, stone artefacts or other traces of human presence: only Kröpelin (1993: 62) mentions the existence of ring-shaped stone settings. In November 2001, during an excavation campaign of the Cologne research project ACACIA (Arid Climate Adaptation and Cultural Innovation in Africa), the author was able to spend a short stay in Zolat el Hammad for the first and to date only time. The volume dedicated to Michał Kobusiewicz offers a good opportunity to briefly introduce the site's rock art and archaeology by means of the notes and observations made there and to bring Zolat el Hammad back into focus as an object of research.

A SHORT HISTORY OF RESEARCH

Douglas Newbold was the first European to describe the rock art in Zolat el Hammad (Newbold 1924; 1928). Already in 1917, nomad Howawir had discovered rock art "near a clump of bushes and trees, called Waara el Gilud (also: Wa'ra el Gilud) – 'The coppice of the Skins'". It was so named, since the Howawir had found the site, "when skinning slaughtered game here" (Newbold 1928: 277). During his very short first stay in 1923, Newbold made some pictures and sketches of the engravings found there (Newbold 1924: 64–67). On another visit in 1927, now together with William Boyd Kennedy Shaw, a more detailed description was possible (Newbold and Shaw 1928; Newbold 1928). "There are represented tailed phallic and plumed men, elephants, giraffes, ostriches, oryx, cattle innumerable, dogs, and several other animals difficult to determine, but possibly including monkeys, addax, rock-rabbits and a lion. There were no camels" (Newbold 1928: 277).

Since then the rock paintings of Zolat el Hammad have been visited again and again. The 11. Deutsch-Innerafrikanische Forschungs-Expedition (DIAFE XI) under Leo Frobenius at the beginning of the 1930s was among the numerous other visitors to the striking sandstone formation. However, due to logistical difficulties (water and fuel shortage), the expedition could only stay for a short time in Zolat el Hammad. A sandstorm made the conditions even more difficult and so photos and some quick sketches were made only (Rhotert 1952: 79; see also Almásy 1935: 207–208; 1997: 223). Rhotert (1952), however, provides a quite detailed record of the rock art in Zolat el Hammad and describes the sandstone rock group as "almost strewn with engravings" (Rhotert 1952: 79; original: "mit Gravierungen geradezu übersät").

In the 1980s, geoscientific and archaeological research projects based at the universities of Berlin and Cologne reached the region. During the excavation campaign of the Cologne project *Besiedlungsgeschichte der Ostsahara* (B. O. S.) at the beginning

of 1984, a longer stop in Zolat el Hammad was possible. Various rock art locations were documented photographically (for pictures see the African Archaeology Archive Cologne [AAArC]1: search term "Zolat"). Among others, this is the "main engraving site", which was already presented by Newbold (1924; 1928) and Rhotert (1952; Fig. 1:II, point A²). Site 84/94 was also documented (see below). The rock art lies on the western side of the area of Zolat el Hammad. Here also the main routes run through the southern Libyan desert, among them the famous Darb el Arba'in, the road of 40 days (for an overview see Riemer and Förster 2013: 52-53).

During a geological survey conducted by the Berlin Collaborative Research Centre 69 in 1985, petroglyphs on the eastern side of Zolat el Hammad were documented (Kröpelin 2004: 114). These had apparently already been discovered by the desert explorer Samir Lama earlier on³ (Berger 1997: 81). Thus two rock art areas can be distinguished: "Zolat el Hammad West", the Waara el Gilud already described by Newbold and Rhotert (Hinkel 1979: 130-131; Kröpelin 1993: 59; Berger 1997: 81) and "Zolat el Hammad East" (Kröpelin 1993: 59-62; 2004: 114-116; Berger 1997). On the platform-like surface of the sandstone hill above the rock formations of Zolat el Hammad East, some circular stone settings with diameters around 2 m were found. These may be remains of human habitation (Kröpelin 1993: 62).

During the field research of the Cologne ACACIA project, Zolat el Hammad was visited several times: In the spring of 1997, for the first time paintings were discovered in a small abri and noted under the site designation S97 RK6 (see below). Further short stays took place in November 2001 and between 2003 and 2005 (Jesse et al., 2013: 84–85; for pictures see AAArC⁴).

THE ROCK ART

The spectrum of rock art depicted in Zolat el Hammad has already been outlined in the first descriptions (Newbold 1924; 1928; Rhotert 1952) and supplemented by further publications (Kröpelin 1993; 2004; Berger 1997; 1999): wild and domesticated animals as well as human figures. There are a large number of depictions of cattle in a wide variety of forms and designs. In addition to very schematic illustrations (e.g., Rhotert 1952: plate XLIII, 4-7), there are clearly more naturalistic ones, which also show

https://arachne.dainst.org/project/afrarchcologne

For the mapping of the "main engraving site" the indications given in the archaeological map of Sudan (Hinkel 1979: 130-131 and map) were used.

Berger (1997: 81) mentions the late 1940s but this seems to be an error.

https://arachne.dainst.org/entity/5061851; arachne.dainst.org/entity/5061852; arachne.dainst.org/ entity/5061848

the pattern of the coat (e.g., Rhotert 1952: plate XLI; AAArC⁵). The variety of the horn forms is striking: "There are high or wide open, lyre-shaped, large round horns, arched to the front, steeply standing upwards, short, flat curved horns standing at an obtuse angle to each other or asymmetrically arranged horns" (Rhotert 1952: 80, see also Tab. p. 102). Dogs are rarely depicted (Rhotert 1952: Taf. XLV, 3 and Taf. XLVII, 1–3). Kröpelin (2004: 114–115, Fig. 11) also mentions goats.

Giraffes clearly dominate the depicted wild animals. Here, too, there are strongly stylised representations (e.g., Rhotert 1952: plate XLIV, 1) as well as more naturalistic ones (e.g., Rhotert 1952: plate XLV, 4-5). Petroglyphs showing "seated" giraffes are striking (e.g., Rhotert 1952: plate XLV, 1; AAArC⁷; see also Berger 1997: 84). Occasionally elephants are depicted (Almásy 1935: 208; e.g., Rhotert 1952: plate XLVI, 1–4; Kröpelin 1993: 61, photo 14b), then surprisingly small. Rhotert (1952: 84) therefore assumes that these were depicted from memory or according to indirect information. Ostriches are present, sometimes in the middle of cattle herds (e.g., Kröpelin 1993: 60, also photo 13b; 2004: 115, Fig. 12). At a rather inaccessible place in Zolat el Hammad East engravings of rhinoceroses were discovered. A real herd is depicted together with human figures with strikingly round heads (Kröpelin 2004: 116, also Fig. 16). Long human figures with rounded heads, mostly without arms and depicted in a static posture, are only known from Zolat el Hammad East (Kröpelin 2004: 114–115). The human representations located in the western part of Zolat el Hammad are clearly different (Newbold 1924; 1928; Rhotert 1952: 82, see also plate XL, 2-3 and plate XLII, 5; AAArC8). More schematic depictions such as sandal-like forms are rare (Rhotert 1952: 86, see e.g., plate XLVII, 6).

The engravings are executed quite differently, partly only deliminated by pecked outlines, partly worked out over the entire surface (Rhotert 1952). On the basis of superposition and patina, a certain time depth of the rock engravings is assumed for both areas (Kröpelin 1993: 60). Paintings have so far only been observed at one point, S97 RK6 (see below). These are very schematically depicted bovids in red and white colour. During the author's one and a half day stay in Zolat el Hammad in November 2001, both rock art areas – Zolat el Hammad East and Zolat el Hammad West – were visited (Fig. 1:II, points B–K). The engravings seen fit well into the spectrum described above. No systematic recording of the rock art was made, only a photographic documentation took place. In the following, some observations will be briefly presented.

⁵ https://arachne.dainst.org/entity/6063264

Translated from the original quotation: "Es gibt hohe oder breiter offene, lyraförmige, große rund, bogenförmig nach vorn gekrümmte, steil aufwärtsstehende, kurze, flach gebogen in stumpfem Winkel zueinander stehende oder auch unsymmetrisch angeordnete Hörner" (Rhotert 1952: 80).

https://arachne.dainst.org/entity/5061848

⁸ https://arachne.dainst.org/entity/6060322



Fig. 2. Zolat el Hammad East, point B. Large frieze with petroglyphs including an Arabic inscription. Photo: F. Jesse.

A larger panel in Zolat el Hammad East (Fig. 1:II, point B) shows, beside animal representations (giraffes, bovids, ostriches) also an Arab inscription (Fig. 2). The name "Rahmadan Koko Muhdir" can be read. According to our accompanying NCAM inspector Muawiya Ali El-Tayeb, this might be a person coming from the Nuba Mountains as "Koko" is a common name there for the eldest son.

In Zolat el Hammad West, engravings were documented at various places (Fig. 1:II, points C-K). The engravings were made on different surfaces – vertical as well as horizontal ones. Often they are veritable friezes, but also single engravings were observed. Higher rocks were also used. On an isolated large sandstone block (Fig. 1:II, point E), engravings were found on the eastern side showing among other things giraffes, bovids with long horns, an elongated human figure and other only badly recognizable engravings. (Fig. 3:A). A large herd of cattle is depicted within a larger frieze together with other animals such as goats (Fig. 1:II, point F; Fig. 4). Superposition indicates that this place was visited again and again. Only about 150 m south a frieze with at least two giraffes was discovered in a rather high position. Very schematic engravings of cattle were seen on the northern side of a stone block (Fig. 1:II, point H; Fig. 3:B). On a horizontal surface near a small rock shelter (Fig. 1:II, point J) the representation of an insect-like animal was discovered next to giraffe representations consisting purely



Fig. 3. Zolat el Hammad West. A – Petroglyphs at point E; B – Petroglyphs at point H; C – Petroglyphs at point K; D – Petroglyphs at point J. Photo: F. Jesse.

of dotted lines (Fig. 3:D). At point K (Fig. 1:II) gazelles respectively antelopes (possibly Oryx?) were found as well as cattle with pronounced horn deformation (Fig. 3:C). This can best be classified in the category of lyre-shaped horns (Rhotert 1952: 102, table), but this representation is much more elaborate than the examples mentioned there. On the eastern side of a large stone block (Fig. 1:II, point D) giraffes, bovids, a human figure, goats and dogs are engraved (Fig. 5). Directly in front of it lay a block chipped off from this stone, which was also densely engraved with giraffes on the chipped side.

FURTHER ARCHAEOLOGICAL OBSERVATIONS – THE SITES

Although rock art has always been the focus of the various visits to Zolat el Hammad, some archaeological sites have also been described during the short stays within the framework of the excavation campaigns of the Cologne projects B. O. S. and ACACIA (Fig. I:II). These are listed here in chronological order of discovery.



Fig. 4. Zolat el Hammad West. Large frieze with different animals among others a cattle herd at point F. Photo: F. Jesse.




Fig. 5. Zolat el Hammad West. Engravings at point D. Photo: F. Jesse.

Zolat el Hammad 84/94

In 1984, an extended loose artefact scatter discovered on a playa-like sediment near the long known rock engravings of Zolat el Hammad (Fig. 1:II, point A) was recorded as site 84/94 (AAArC⁹). Among the stone artefacts, which are mainly made of coarser and fine-grained quartzite, some segments were recorded. A few pieces of pottery were found, among them sherds with a Dotted-Wavy-Line pattern (AAArC¹⁰). On the east side of the hills, a small cave without sediment was discovered, in which some "younger" sherds were lying, among them a rim sherd with a kind of herringbone pattern (AAArC¹¹).

S97 RK6

At the beginning of March 1997, a small shelter located on a promontory between the northern boulders of Zolat el Hammad was discovered. (Fig. 1:II; Fig. 6:A) The shelter extends over about 3 × 3 m and has in it very schematic representations of bovids in red and white colour (Fig. 6:B). Engravings are also present. Pottery with fine quartz temper as well as unretouched stone artefacts were observed.

During the stay in November 2001, in between the sandstone formations of Zolat el Hammad East, flakes and much eroded pottery were observed at many places. At one place, however, a denser artefact scatter justified a site documentation (S01 NP10).

S01 NP10

The open air site with a loose artefact scatter extends over an area of about 80×50 m. Decorated and undecorated pottery was observed. All sherds were very worn and rounded and heavily tempered with quartz. Among the decorative patterns there were horizontal rows of dots impressed with rocker technique. For the production of stone flakes, a brown silicified sandstone was used as well as quartzite of ochre colour, little chalcedony and quartz. Upper and lower grinding stones were observed as well as animal bones (e.g., bovid tooth lamella fragments).

S01 NP11

This is a small, very flat shelter filled with sandy sediment, which does not appear to be of great depth. A stone post in the entrance of the shelter had two fainted engravings on its left side. Animals are represented. It was, however, not possible to further identify them. Inside the shelter a few flakes of quartzite (some with retouch) were found as well as a few bone splinters and pieces of ostrich eggshell. One half of a lower

⁹ https://arachne.dainst.org/entity/6060322

https://arachne.dainst.org/entity/6064266

¹¹ https://arachne.dainst.org/entity/6060987





Fig. 6. Site S97 RK6. A – Overview of the site; B – Schematic paintings of bovids in red colour. Photo: R. Kuper.



Fig. 7. The petroglyphs at site S01 NP12. Photo: F. Jesse.

grinding stone made of a highly micaceous granitoid lay in front of the shelter. Large flakes mostly made from a brown fine-grained quartzitic sandstone and partly with edge retouch were present. Only few quartz flakes were observed. Two hammerstones, one made of quartz, as well as one core made of a bright quartzite and one upper grinder were also recorded.

S01 NP12

On the western bank of a valley through which the Darb el Arba'in runs, a small rock shelter was discovered. The place offers a perfect view over the valley where some acacias grow and thus also over the Darb el Arba'in. Therefore the shelter might have been used as a *poste de guetteur*, a guard. Three pecked petroglyphs representing animals (among them one giraffe) were found on a stone which borders the shelter to the southeast (Fig. 7). Unretouched lithic artefacts were observed.

CONCLUDING REMARKS

In a nutshell, the spectrum of rock engravings depicted at Zolat el Hammad includes domesticated and wild animals as well as human figures. A striking feature of the cattle depictions is the diversity of the horn forms, which can be seen as an expression

of the importance of cattle for prehistoric groups, similar to the sometimes careful depiction of coat patterns. Within the group of wild animals, giraffe representations dominate. The unusual round-headed human figures in Zolat el Hammad East are so far unique in the Libyan Desert (Kröpelin 2004: 116; for the figures also Berger 1999). So far no camel representation has been found, which gives an indication of the chronological position of the rock art. The engravings in Zolat el Hammad East and West are different from a stylistic point of view as the animals and figures are differently worked. However, a much more detailed recording should take place for verification and refinement of this statement. Most engravings are found at places which can easily be reached, and only seldom are friezes at high altitudes. The few paintings at site S97 RK6 are remarkable. In the southern Libyan desert engravings are much more numerous, e.g., in Jebel Tageru (Newbold 1928) or Lower Wadi Howar (Kröpelin 2004; Jesse 2005).

Different time horizons for the rock art of Zolat el Hammad can be recognised on the basis of patina and superposition. Due to their patina, the rhinoceroses, together with the round-headed human figures, are probably among the oldest representations in Zolat (Kröpelin 2004: 116). In the light of the numerous depictions of cattle, the bulk of the engravings was certainly made by cattle herders. These were present in the Wadi Howar region since the end of the 5th millennium BC. Pastoral groups are attested up to the 2nd millennium BC (Jesse and Keding 2007; Jesse et al., 2013). The lack of camel representations also indicate that Zolat el Hammad was obviously no longer frequented after the onset of today's aridity during the 2nd millennium BC. Beyond the rock art itself, due to a lack of diagnostic finds, the archaeological observations made so far are not sufficient to clearly identify phases and patterns of human use. A longer research visit with a comprehensive documentation not only of the rock art but also of the archaeological sites in the whole area of Zolat el Hammad would certainly provide more information here.

REFERENCES

Almásy, L. E. 1935(1934). Ismeretlen Szahara (Unknown Sahara). Budapest, Franklin Társulat.

Almásy, L. E. 1997. Schwimmer in der Wüste. Auf der Suche nach der Oase Zarzura. Innsbruck, Haymon.

Berger, F. 1997. Report about a Petroglyph Site at Zolat el Hammad in the Libyan Desert, Northern Sudan. In S.-A. Pager (ed.), Rock Art Research – Moving into the Twenty-First Century, 80–93. Okahandja (Namibia). Occasional SARARA Publication No. 4, Southern African Rock Art Association.

Berger, F. 1999. The humans from Zolat el Hammad (Sudan) a status report. Cahiers de l'Association des Amis de l'Art Rupestre Saharien (AARS) 5: 5-7.

Hinkel, F. W. 1979. The Archaeological Map of the Sudan II. The Area of the South Libyan Desert. Berlin, Akademie-Verlag.

- Jesse, F. 2005. Rock Art in Lower Wadi Howar, Northwest Sudan. Sahara 16: 27–38.
- Jesse, F. and Keding, B. 2007. Holocene Settlement Dynamics in the Wadi Howar Region (Northern Sudan) and the Ennedi Mountains (Chad). In O. Bubenzer, A. Bolten and F. Darius (eds), *Atlas of Cultural and Environmental Change in Arid Africa*, 42–43. Köln. Africa Praehistorica 21.
- Jesse, F., Keding, B., Lenssen-Erz, T. and Pöllath, N. 2013. 'I hope your cattle are well': Archaeological Evidence for Early Cattle-centred Behaviour in the Eastern Sahara of Sudan and Chad. In M. Bollig, M. Schnegg and H.-P. Wotzka (eds), *Pastoralism in Africa. Past, Present and Future*, 66–103. New York-Oxford, Berghahn.
- Kröpelin, S. 1993. Zur Rekonstruktion der spätquartären Umwelt am Unteren Wadi Howar (Südöstliche Sahara / NW-Sudan). Berlin. Berliner Geographische Abhandlungen 54.
- Kröpelin, S. 2004. New petroglyph sites in the Southern Libyan Desert (Sudan-Chad). Sahara 15: 111–117.
- Newbold, D. 1924. A Desert Odyssey of a Thousand Miles. Sudan Notes and Records 7: 43-92.
- Newbold, D. 1928. Rock pictures and archaeology in the Libyan Desert. Antiquity 2: 261-291.
- Newbold, D. and Shaw, W. B. K. 1928. An Exploration in the South Libyan Desert. *Sudan Notes and Records* 11: 103–194.
- Riemer, H. and Förster, F. 2013. Ancient desert roads: Towards establishing a new field of archaeological research. In F. Förster and H. Riemer (eds), *Desert Road Archaeology in Ancient Egypt and Beyond*, 19–58. Köln. Africa Praehistorica 27.
- Rhotert, H. 1952. Libysche Felsbilder. Ergebnisse der XI. und XII. Deutschen Inner-Afrikanischen Forschungs-Expedition (DIAFE) 1933/1934/1935. Darmstadt.