
## Institute of Archaeology and Ethnology Polish Academy of Sciences



# Archaeologia Polona vol. 58: 2020

Special theme:
PREHISTORY OF NORTH-EAST AFRICA
Volume dedicated to Prof. Michał Kobusiewicz
on his 80th birthday

# Archaeologia Polona

Volume 58 : 2020

Editor: DAGMARA H. WERRA **Associate Editor** MARZENA WOŹNY

**International Advisory** 

Prof. PETER BOGUCKI - Princeton University, USA

Board:

Prof. MARTIN GOJDA – University of Western Bohemia, Pilsen, Czech Republic Prof. ANTHONY HARDING - University of Exeter, Great Britain

Prof. MARIA IACOVOU – University of Cyprus, Nicosia, Cyprus Prof. CAROLA METZNER-NEBELSICK – University of Munich, Germany

Prof. BJØRNAR OLSEN – University of Tromsø, Norway Prof. GUIDO VANNINI – University of Florence, Italy

PRZEMYSŁAW BOBROWSKI AND MIROSŁAW MASOJĆ Editors of the volume:

PAUL BARFORD Linguistic consultation:

Cover illustration: MACIEJ JÓRDECZKA

Reviewers: Mirosław Furmanek (Wroclaw), Elena Garcea (Cassino), Maria Gatto

> (Leicester), Bolesław Ginter (Cracow), Tomasz Herbich (Warsaw), Karla Kroeper (Berlin), Alice Leplongeon (Leuven), Maria Kaczmarek (Poznan), Andrea Manzo (Naples), Arkadiusz Marciniak (Poznan), Henryk Paner (Gdansk), Tomasz Płonka (Wroclaw), Włodzimierz Rączkowski (Poznan), Andrzej Rozwadowski (Poznan), Jiří Svoboda (Brno), Philip Van Peer

(Leuven), András Zboray (Budapest).

**Editorial office:** Institute of Archaeology and Ethnology

> POLISH ACADEMY OF SCIENCES, 00-140 Warsaw; Al. Solidarności 105

Tel. (4822) 6202881 ext. 154; Fax. (4822) 624 01 00 E-mail: archaeologiapolona@iaepan.edu.pl Website: http://journals.iaepan.pl/apolona

DOI: 10.23858/APa

DOI: 10.23858/APa58.2020

Archaeologia Polona Copyright © 2020 by Institute of Archaeology and Ethnology Polish Academy of Sciences. All articles in this volume are published in an open access under the CC BY 4.0 license (https://creativecommons.org/licenses/by/4.0/).

> PUBLISHED BY THE INSTITUTE OF ARCHAEOLOGY AND ETHNOLOGY POLISH ACADEMY OF SCIENCES, WARSAW, POLAND

DOBRY SKŁAD Marta Duda Typeset: Printed and bound by PARTNER POLIGRAFIA, Białystok

### **Editorial**

The current, 58th volume of Archaeologia Polona with the special theme – The Prehistory of North-East Africa is devoted to Professor Michał Kobusiewicz on the occasion of the 80th anniversary of his birth. Being aware of Michal's many significant research achievements, we would like through this collection of contributions to especially honour the African chapter of his scientific life. Although he has been engaged in activities in several African countries, over most of this period, his main areas of research were Egypt and Sudan. The Polish contribution to research on the prehistory of NE Africa has a long tradition. This goes back at least to the launch and initial projects of the Combined Prehistoric Expedition (CPE) in Egyptian and Sudanese Nubia in the early 1960s (Wendorf 1965). Michał Kobusiewicz was part of the first wave of Polish prehistorians contributing to the work of the CPE, joining the expedition in 1967. Since then, he has taken part in several dozen African missions resulting in abundant publications greatly increasing knowledge about the past of NE Africa. We may for example mention the articles in Science (Wendorf et al., 1976; 1984) or the monograph The Production, Use and Importance of Flint Tools in the Archaic Period and the Old Kingdom of Egypt (Kobusiewicz 2015). A detailed account of the African activities and publications of Michał Kobusiewicz are given in the initial chapters of this volume, the first by Romuald Schild - The African Chapter in the Scientific Life of Professor Michał Kobusiewicz and the second, compiled by Przemysław Bobrowski - African Research of Michał Kobusiewicz: Calendar and Bibliography. Judging by this presentation of the geographical and chronological scope of interests and scientific results, it would perhaps not be an exaggeration to suggest that Michał Kobusiewicz, may justifiably be considered as one of the few individuals that could be considered as a colossus of African archaeology. Fred Wendorf, in his Desert Days, describing a field school for Egyptian inspectors writes that Michał was: "regarded as a great teacher and knew more about lithic typology than anyone in the camp, except possibly Schild" (Wendorf 2008: 272).

The papers in this volume honouring Michał Kobusiewicz have been written by his friends, colleagues, acquaintances and also by former students and present collaborators. All consider the archaeology of NE Africa with the same broad chronological and thematic scope as the interests of Professor Kobusiewicz.

The first four papers consider the oldest episodes of hominin presence in NE Africa. Mirosław Masojć and colleagues in their paper *Acheulean Bifaces from Khor Shambat, Omdurman (Sudan), Comparative Studies in the Nubian Context* discuss a recently discovered Palaeolithic assemblage from Omdurman and its statistical comparison with

several other Acheulean sites. The second paper, The Middle Palaeolithic Assemblage with Bahari Technique from Site 21b in Deir el-Bahari (Western Thebes), Upper Egypt by Barbara Drobniewicz and Bolesław Ginter presents interesting knapping technique observed in the Egyptian Palaeolithic assemblage from Deir el-Bahari. Marta Osypińska and colleagues focus on the *The PalaeoAffad Project and the Prehistory of the Middle Nile*. The last article in this group, by Donatella Usai, *The Qadan, the Jebel Sahaba Cemetery* and the Lithic Collection, reassesses the chronology and affiliation of the world-famous Sudanese cemetery with the oldest evidence of warfare.

The second group of contributions consider Mesolithic and Neolithic societies both from Egypt and Sudan in the form of a site reports, geophysical surveys and a synthetic papers. Lenka Varadzinová and Ladislav Varadzin report on The First Notes on the Second Khartoum Mesolithic Cemetery at Jebel Sabaloka (Sudan). Another Mesolithic and Neolithic cemetery from Omdurman, Sudan is presented by Maciej Jórdeczka and colleagues in the next paper, Neolithic Inhabitants of Khor Shambat 1, Sudan. The third paper in this group, Comparison of Different Gouge Collections from Central Sudan by Katarína Kapustka and Małgorzata Winiarska-Kabacińska, involves technological and functional analysis of Neolithic gouges from Sudanese collections. An important Neolithic sites in the Egyptian Desert is discussed by Jacek Kabaciński and a group of co-authors and by Przemysław Bobrowski and colleagues in the next two papers, Towards Understanding the Late Neolithic of the Egyptian Western Desert: Gebel Ramlah, Site E-16-02 and The Early Holocene Archaeological Evidence (Site E-05-1) in Bargat El-Shab (Western Desert Egypt). It must be said that geophysical surveys have been very rarely undertaken on prehistoric NE African sites, but one is reported by Fabian Welc and Przemysław Bobrowski from the area of Bargat El-Shab in the paper titled: Results of Geophysical Survey in Bargat El-Shab in Southern Egypt. Insight into the Early Holocene Settlement Pattern of the El Nabta/Al Jerar Interphase. The last paper in this group, Recent Research on Neolithic and Predynastic Development in the Egyptian Nile Valley by Agnieszka Mączyńska, is an important review of the recent results of studies concerning the origins of the Neolithic in Northeastern Africa.

The next group, of two papers, considers the later prehistory of the area. The first of them, A few Remarks about Cosmetic Palettes from Tell el-Farkha by Krzysztof Ciałowicz discusses an aspect of this important site in the Nile delta. The second paper, Flints from the Road: on the Significance of two Enigmatic Stone Tools Found along the Darb el-Tawil written by Heiko Riemer and Karin Kindermann, discusses the phenomenon of the interpretation of surface lithic finds and the issue of knapped stone artefacts being produced and used in the period after the Stone Age in Africa.

Rock art, one of the beloved subjects of Michał Kobusiewicz's research, is the theme of the fourth and last group of papers in this volume. Friederike Jesse presents her observations from the Sudanese site Zolat el Hammad in the paper titled: Rock Art and Archaeology - a Short Visit to Zolat el Hammad, Northern Sudan and Paweł Lech Polkowski discusses rock art from Egyptian Dakhleh Oasis: Animal Hill - a Large Prehistoric Rock Art Site CO178 in the Central Dakhleh Oasis, Egypt.

We believe that the above listed contributions, in many cases based on or discussing the results of Michał Kobusiewicz's research, represent the range of his scientific involvement with Africa, and thus form a tribute to his work. These fifteen papers have been reviewed and improved by a group of international reviewers to whom we owe our gratitude. In alphabetical order the following reviewers were so kind to contribute to improving this volume: Mirosław Furmanek (Wroclaw), Elena Garcea (Cassino), Maria Gatto (Leicester), Bolesław Ginter (Cracow), Tomasz Herbich (Warsaw), Karla Kroeper (Berlin), Alice Leplongeon (Leuven), Maria Kaczmarek (Poznan), Andrea Manzo (Naples), Arkadiusz Marciniak (Poznan), Henryk Paner (Gdansk), Tomasz Płonka (Wrocław), Włodzimierz Rączkowski (Poznan), Andrzej Rozwadowski (Poznan), Jiří Svoboda (Brno), Philip Van Peer (Leuven), András Zboray (Budapest).

Finally, the editors would like to express our wish that this volume will reach a broad audience. It was a pleasure to edit and work on the volume to honour the Professor whom we not only respect as a scientist but also admire a lot as a person. On behalf of all the contributors to this volume, the authors and the reviewers, we would like to wish Michał many more successes and achievements in his ongoing work in Africa!

> Przemysław Bobrowski Mirosław Masojć

#### REFERENCES

- Kobusiewicz, M. 2015. The Production, Use and Importance of Flint Tools in the Archaic Period and the Old Kingdom of Egypt. Oxford.
- Wendorf, F. 1965. Contributions to the Prehistory of Nubia. Dallas, Texas, Fort Burgwin Research Center and Southern Methodist University Press.
- Wendorf, F. 2008. Desert Days: My Life As a Field Archaeologist. Dallas, Texas, Southern Methodist University Press.
- Wendorf, F., Schild, R., Close, A. E., Donahue, D. J., Jull, A. J. T., Zabel, T. H., Wieckowska, H., Kobusiewicz, M., Issawi, B. and el Hadidi, N. 1984. New radiocarbon dates on the cereals from Wadi Kubbaniya. Science 225(4662): 645-646.
- Wendorf, F., Schild, R., Said, R., Haynes, C. V., Gautier, A. and Kobusiewicz, M. 1976. The Prehistory of the Egyptian Sahara. Science 193(4248): 105-114.

### **CONTENTS**

Editorial	Ι
SPECIAL THEME: PREHISTORY OF NORTH-EAST AFRICA VOLUME DEDICATED TO PROF. MICHAŁ KOBUSIEWICZ ON HIS 80th BIRTHDAY	
The African Chapter in the Scientific Life of Professor Michał Kobusiewicz  **Romuald Schild***	9
African Research of Michał Kobusiewicz: Calendar and Bibliography	
Przemysław Bobrowski	17
Acheulean Bifaces from Khor Shambat, Omdurman (Sudan), Comparative Studies in the Nubian Context Mirosław Masojć, Amel Hassan Gismallah, Grzegorz Michalec, Andrzej Galaś	
and Maciej Jórdeczka  The Middle Palaeolithic Assemblage with Bahari Technique from the Site 21b in Deir el-Bahari (Western Thebes), Upper Egypt	39
Barbara Drobniewicz and Bolesław Ginter	63
The PalaeoAffad Project and the Prehistory of the Middle Nile  Marta Osypińska, Piotr Osypiński, Marek Chłodnicki, Michał Kuc, Paweł Wiktorowicz  and Robert Ryndziewicz	70
The Qadan, the Jebel Sahaba Cemetery and the Lithic Collection  **Donatella Usai***	
The First Notes on the Second Khartoum Mesolithic Cemetery at Jebel Sabaloka (Sudan)  Lenka Varadzinová and Ladislav Varadzin	121
Neolithic Inhabitants of Khor Shambat 1, Sudan Maciej Jórdeczka, Łukasz Maurycy Stanaszek, Przemysław Bobrowski, Marek Chłodnicki and Iwona Sobkowiak-Tabaka	135

Comparison of Different Gouge Collections from Central Sudan  Katarina Kapustka and Malgorzata Winiarska-Kabacińska
Towards Understanding the Late Neolithic of the Egyptian Western Desert: Gebel Ramlah, Site E-16-02 Jacek Kabaciński, Agnieszka Czekaj-Zastawny, Hebatallah A. A. Ibrahim and Jakub Mugaj 179
The Early Holocene Archaeological Evidence (Site E-05-1) in Bargat El-Shab (Western Desert Egypt) Przemysław Bobrowski, Maria Lityńska-Zając, Marta Osypińska and Maciej Jórdeczka 195
Results of Geophysical Survey in Bargat El-Shab in Southern Egypt.  Insight into the Early Holocene Settlement Pattern of the El Nabta/Al Jerar Interphase Fabian Welc and Przemysław Bobrowski
Recent Research on Neolithic and Predynastic Development in the Egyptian Nile Valley  **Agnieszka Mączyńska***
A few Remarks about Cosmetic Palettes from Tell el-Farkha  **Krzysztof M. Cialowicz**  245
Flints from the Road: on the Significance of two Enigmatic Stone Tools Found along the Darb el-Tawil Heiko Riemer and Karin Kindermann
Rock Art and Archaeology – a Short Visit to Zolat el Hammad, Northern Sudan  Friederike Jesse
Animal Hill – a Large Prehistoric Rock Art Site CO178 in the Central Dakhleh Oasis, Egypt  Paweł Lech Polkowski
DISCUSSIONS AND CRITICISM
Green Saharas, Grey Markets: Commercial Exploitation of North African Prehistory, an Overview  Paul M. Barford
BOOK REVIEWS
Iwona Sobkowiak-Tabaka, <i>Rozwój społeczności Federmesser na Nizinie Środkowoeuropejskiej</i> [The Development of Federmesser Communities on the Central European Plain], Warszawa 2017 ( <i>Andrzej Wiśniewski</i> )




Photo: M. Jórdeczka Professor Michał Kobusiewicz at Meroe (Sudan, 2012)

# The PalaeoAffad Project and the Prehistory of the Middle Nile

Marta Osypińska<sup>a</sup>, Piotr Osypiński<sup>b</sup>, Marek Chłodnicki<sup>c</sup>, Michał Kuc<sup>d</sup>, Paweł Wiktorowicz<sup>e</sup> and Robert Ryndziewicz<sup>f</sup>

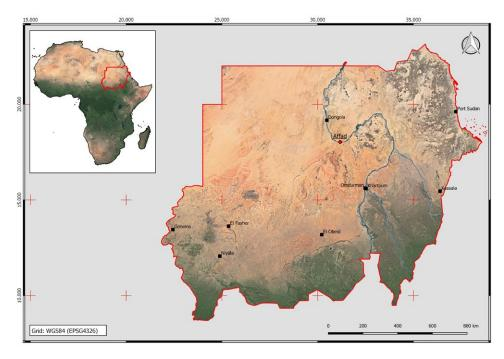
Current work on the PalaeoAffad Project allows us to contribute greatly to the legacy of prehistoric research in the Middle Nile Valley. This paper presents the state of research on Late Pleistocene settlement on both banks of the river. Based on absolute dates obtained in the Affad Basin (since MIS5 up to the 5th millennium BP), the prehistory of the area has become an important reference point for general NE-African studies. We were able to investigate most of the Palaeolithic sites there before the landscape was totally changed by the industrial farms in areas that had been inaccessible for traditional agriculture up to now.

KEY-WORDS: Archaeological heritage, Prehistory, Southern Dongola Reach, Sudan

#### INTRODUCTION

In taking his first steps in Africa, the Polish archaeologist Michał Kobusiewicz participated in the Combined Prehistoric Expedition (CPE) research project near Debba. At the end of the 1960s, the area was poorly urbanized, and archaeological research was not yet facing the threat of site annihilation. Nevertheless, this expedition, led by Anthony Marks, never returned to the Southern Dongola Reach. The involvement

- Institute of Archaeology and Ethnology, Polish Academy of Sciences, Rubież Street 46, 61-612 Poznan, Poland; e-mail: archeozoo@o2.pl; ORCID: 0000-0003-4603-9245
- Institute of Archaeology and Ethnology, Polish Academy of Sciences; Rubież Street 46, 61-612 Poznan, Poland; e-mail: piotr.osypinski@gmail.com; ORCID: 0000-0001-7843-224X
- <sup>c</sup> Archaeological Museum in Poznan; Wodna Street 27, 61-781 Poznan, Poland. e-mail: mchlod@man. poznan.pl; ORCID: 0000-0002-1728-464X
- d Independent Researcher, Wrocław; e-mail: kucmicha@gmail.com; ORCID: 0000-0003-4828-3778
- Institute of Archaeology and Ethnology, Polish Academy of Sciences; Rubież Street 46, 61-612 Poznan, Poland; e-mail: wiktorowicz@iaepan.poznan.pl; ORCID: 0000-0002-3897-0948
- Institute of Archaeology and Ethnology, Polish Academy of Sciences; Al. Solidarności 105, 00-140 Warsaw, Poland; e-mail: robert.ryndziewicz@gmail.com; ORCID: 0000-0002-8443-8362



**Fig. 1.** Location of the Affad Basin (Southern Dongola Reach). Satellite image: ESRI. Computer graphics: P. Wiktorowicz.

of Professor Kobusiewicz, however, was not forgotten and in the mid-1990s he was invited once again to participate in a Nubian Stone Age research project, this time by the Royal Ontario Museum which conducted a survey on the right bank of the Nile. The prehistoric sites discovered at that time attracted the attention of the project leader, Krzysztof Grzymski, who decided to entrust them to experienced prehistorians from Poznan. According to the account of the professor himself, Jebel Kobkabba – the name of a small rocky hill where the research trench was set up – commemorated the names of Kobusiewicz and Kabaciński.

Until 1997, no comprehensive research had been conducted on the Stone Age in this part of the Nile Valley (Fig. 1). Only one other project, directed by Bogdan Żurawski, marked the beginning of a wide-range, multi-aspect survey of prehistoric settlement remnants on the right bank of the Nile from Old Dongola, to the suburbs of ancient Napata. At that time, 300 locations of Stone Age chronology were recorded in a zone several hundred metres wide in what was then a belt touching the crops and settlement. At that time, Sudan did not differ significantly from what Prof. Kobusiewicz had known from his CPE research. As it seems now, these were to be the last

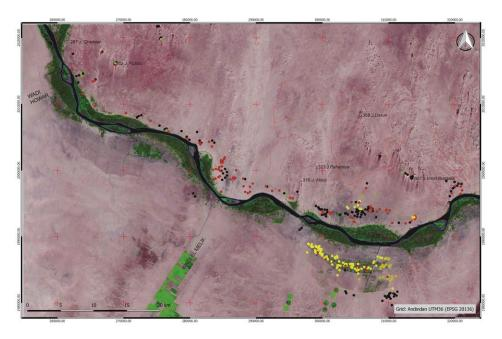


Fig. 2. Location of prehistoric sites in Southern Dongola Reach (all projects described in this text).

The background – satellite image (Landsat 7) and modern range of agricultural crops.

Chronology of prehistoric sites: green – ESA; black – MSA; red – early Holocene (Mesolithic / Early Neolithic); yellow – middle Holocene (Middle Neolithic).

Computer graphics: P. Wiktorowicz and P. Osypiński.

years of such conditions in the middle part of the Nile Valley, namely with electricity provided solely from generators, a sparse telecommunications network and a lack of paved roads and bridges. It was also the most urgent time to record the landscape of the past cultures of this area. Indeed, within just two decades, most archaeological sites discovered by Southern Dongola Reach Survey (SDRS) have ceased to exist.

This essay presents the current state of knowledge about the settlement at Southern Dongola Reach during the Stone Age (Table 1) contributed by the PalaeoAffad Project. Exploration of both banks of the Nile was presented in geographical and historical order addressing the advances in prehistoric archaeology of Africa in general. The example of the Affad Basin micro-region, shows also the scale of irreparable damage to the preserved cultural heritage that has occurred in this region over the last two decades (Fig. 2).

Project financed by a research grant of the National Science Centre, Poland: UMO-2015/18/E/HS3/00416.

Table 1. Summary of the Southern Dongola Reach prehistory. The secondary context of the artefats occurence marked in italics. Chronological estimations based on new dates from the PalaeoAffad Project to be published soon with extensive comments of specialists in the luminescence and electro-spin resonance dating. MIS - Marine Isotope Stage.

MULTAGA	СРЕ	LEFT BANK	time flow (ka)	RIGHT BANK	SDRS – MTC I (Mode 2)	SDRS – MTC II (Mode 3)	SDRS - MTC IV (Mode 5)
				inselbergs	9 loci		
	sec. 3 loci		pre-MIS5	eroded palaeosoil	Afd 115, Afd 118		
		MIS	S5 since 13	0 ka			
	sec. 4 loci			inselbergs		J. Kobakabba + c. 30 loci	
93 (L.3), 97 (L.3), 106, 108 – Nubian Complex	N2 – Sangoa/ Lupemban	reddish-brown silt with concretions	134±13 92.1±7.9 76.5±7.0	reddish sand			
		MI	S4 since 74	ka			
sec. 93 (L.2), 97 (L.2) – Nubian Complex + tanged tools	N6 – "Khormusan-like"	erosion – gravels, sands	>40 51.5±4.8 25.3±2.1	gravel sheet		sec. Afd121, Afd119, Afd108	
		MI	S3 since 60	) ka			
			60.1±8.7	clay, silts			
			57.8±9.6				
			56.8±4.8	sand, silts		Afd23, Afd111	
			46.0±4.8			Afd131, Afd24	
			(25.62	.1		Afd124, Afd134	
			42.5±6.3	silt		second. >100 loci	
	MIS2 since 24 ka						
		MI	S1 since 11				1.614.00
		Girra formation,	8.8-8.5	eroded palaeosoil			Afd128, Afd121
MTG3 +6 loci	Karmakol - 7 loci	eroded palaeosoil	8.4-8.2	eroded palaeosoil			Afd125 + >100 loci
	Tergis - 8 loci			-			
			7.0-6.8	eroded paleosoil			Afd119
65 loci	Karat - 19 loci	eroded	6.5-6.2	eroded palaeosoil			>10 loci
		palaeosoil	6.2-5.9	eroded palaeosoil			Afd130
	el-Melik - 13 loci						

#### STONE AGE SITES ON THE LEFT BANK OF THE NILE

#### The Stone Age as revealed by the Combined Prehistoric Expedition

The area between Debba and Korti was chosen in 1966 by researchers from the Southern Methodist University (Marks et al., 1968; de Heinzelin 1968) as suitable for obtaining material referring to finds from Lower Nubia (Wendorf 1968) and expanding our knowledge of the prehistory of sub-Saharan Africa. This area was located far to the south of Batn el-Hajar, a cataract (II) recognized as an eternal border area of cultural zones along the river. It also embraced the mouth of a large ephemeral river channel, Wadi el-Melik, crossing the southern areas up to Kordofan. Geological units (formations) of two stages of river sedimentation revealed the presence of Stone Age settlement remains. Most of the "early-ceramic" sites were recorded on the surface of the Girra alluvial formation terraces, divided into named groups: Early Khartoum Related (Karmakol, according to Hays 1971a), Tergis, Karat and El-Melik (following their chronological position: Hays 1971b; Marks and Ferring 1971; Shiner 1971). In turn, the Goshabi formation had a three-part structure in a normal stratigraphic succession. The base of the formation was made of calcacerous silts, with fluvial sands being deposited above them, while the top was made of gravels. Collections of lithics were recorded in situ within the sands, and on the surface of the silt layers. Three assemblages of Palaeolithic artefacts originated from the Goshabi formation: N2 (identified by the presence of bifacial forms as the Sangoa/Lupemban industry), the relatively younger N6 (without bifacial forms – identified as Khormusan-related industry) and the least characteristic and one derived from a secondary context, namely N91.

The next research on the late Pleistocene and Holocene geological development of the Nile valley produced new interpretations of finds from the vicinity of Debba. Fred Wendorf and Romuald Schild (Wendorf and Schild 1992: 45) believed that the Goshabi formation sediments corresponded to late-Middle Palaeolithic valley alluviation and should be dated slightly later than 70 ka (kilo-years ago).

# Rescue excavation project related to the resettlement of the Fourth Cataract population

As part of a salvage project related to the construction of a dam on the Fourth Cataract, a survey was carried out in 2003 on several Palaeolithic sites, as well as extensive field research on early-Holocene sites in Multaga (Geus and Lecointe 2003; Garcea 2003). The occurrence of Palaeolithic assemblages was revealed in alluvial terraces (silts, gravels) corresponding to three stages of accumulation (with no reference to the previous findings of the CPE). The oldest stage was determined by the layering of sandy clay of a red-brown colour. Although there were artefacts made of local chert manufactured using Levallois or discoid methods, no bifacial products were recorded. Due to the low number of specimens, this material was described as related

to the Nubian technocomplex. The next stage of sedimentation in the studied area was initiated by the erosion of the uppermost parts of older units. The only indication of the absolute chronology of the gravels deposited during this episode is as the result of the radiocarbon dating of shells, which went beyond the method's range, e.g., >40 ka (Williams et al., 2010). These deposits contained collections of lithics of a similar raw material and with Middle Palaeolithic technological characteristics, although tools with shaped tangs appeared among retouched forms. According to the author of the study (Garcea 2003), these last elements testify to the impact of the Aterian technocomplex on the lithic traditions of the Middle Nile Valley. The youngest deposits in this part of the record had surface layers known as Holocene paleosoil remnants. In addition to single Palaeolithic items, numerous Early Holocene artefacts were recorded there.

Additionally, extensive settlements, identified as early Holocene in age, bore traces of advanced erosion - no stratigraphy or cut features were found, despite the seemingly good state of preservation of the artefacts themselves. Attempts at radiocarbon dating of chaff-tempered pottery have produced positive results and allow the time of the functioning of early Neolithic/Mesolithic settlements to be dated to the second half of the 7th millennium BC (c. 7500 BP after Gatto 2006 = c. 6400 cal BC).

Among nearly a hundred Holocene sites, the vast majority comprised small clusters of archaeological material and small pebbles. In many cases, exploration revealed that these were the remains of Neolithic burials (Geus and Lecointe, 2003; Peressinotto et al., 2004). Their characteristic feature in relation to other Neolithic cemeteries in the Sudanese section of the Nile valley was the scattering of single burials over a large area. The authors of the study interpreted this phenomenon as reflecting the nomadic character of the culture in the Southern Dongola Reach at that time. Numerous finds of ceramic vessels – including caliciform beakers and two 14C dates – allowed one to determine the approximate age of these burials to a period between 4550 and 4250 BC (after Salvatori and Usai 2008: Fig. 13.7).

#### PREHISTORY OF THE RIGHT BANK OF THE NILE IN THE SOUTHERN DONGOLA REACH

#### Preliminary studies of Jebel Kobkabba site

The site of Jebel Kobkabba (Kobusiewicz and Kabaciński 1996) was explored in 1994. It was a lithic workshop located on an outcrop of ferruginous sandstone. The large accumulation of artefacts in a relatively small space (100 × 50 m) and its location on the flat top of small hill resulted in the selection. The site was located about 1600 m east of the river, about 25 m above the present-day floodplain. Sediments containing Palaeolithic artefacts were not associated with the river accumulation. In both exposed

soil profiles, only two horizons were visible (the upper one about 20 cm thick, yellow-grey in colour; and the bottom one reaching the bedrock at a depth of about 40 cm, reddish in colour), a record of the different conditions for the precipitation of iron oxides. Most of the artefacts lay on the modern surface, although individual artefacts (bearing traces of much less intense erosion) were also recorded in both subsurface horizons. According to the authors, the lithics had remained in an undisturbed position. Among more than 700 artefacts, there were handaxes, tools of a chopper type, numerous discoidal cores and the most numerous artefacts, namely flakes from centripetal reduction. Taxonomically, the assemblage from Jebel Kobkabba was assigned to the Mousterian technocomplex known from CPE studies between the Second and First Cataracts, while the presence of handaxes was an indication of the B variant (after Marks 1968). The nature of the site was defined as a multiple-use workshop located directly on the outcrops of the raw material, namely ferruginous sandstone.

#### The Southern Dongola Reach Survey

Since 1997, the right-bank section of the valley, from Old Dongola to the suburbs of Karima, became a research area of the Polish Combined Archaeological Expedition to the Middle Nile Valley, led by Bogdan Żurawski (Żurawski 2003). The project known as the Southern Dongola Reach Survey, was aimed at understanding archaeological settlement patterns. Among almost one thousand recorded archaeological sites, there were nine loci with handaxes, 130 locations containing lithic artefacts of the Levallois tradition and 155 sites with correlates of microlithic traditions (Osypiński 2003). Due to the nature of the available data, namely random surface collections, a lack of defined geomorphological contexts and absolute dating, determination of their taxonomic affiliation proved to be extremely difficult. Based on the analysis of morphology and technology of lithics manufacturing, only a general division of assemblages was conducted, indicating four categories (Morpho-Technological Categories - MTC) that corresponded generally to the "modes" as proposed by G. Clark (1969). There was a lack of assemblages corresponding to the oldest, namely pre-Acheulian manufacturing traditions, and pre-Holocene blade traditions (non-microlithic). On the other hand, doubts arose due to microlithic sets that were not accompanied by the finding of ceramic fragments (MTC III). Although they could be interpreted as the remnants of settlement of late-Palaeolithic groups (analogically to Lower Nubia), they could also be highly eroded early-Holocene sites.

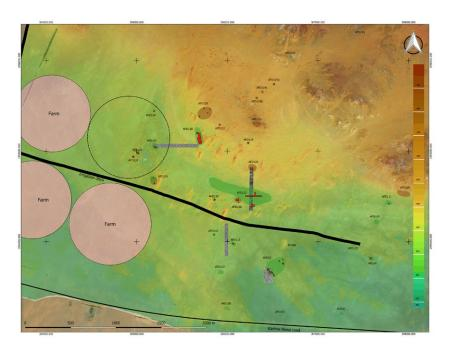
While the surface research phase of the project was completed in 2002, its results still need to be verified and refined. They do, however, indicate the great potential of the prehistoric sites in the Southern Dongola Reach, both those appearing on the surface of river sediments, as well as in the contexts preceding the modern hydromorphological regime of the Nile.

#### The Contribution of the Affad Project

The continuation of the SDRS research project is referred to as the PalaeoAffad project – although it is primarily focused on the exploration of Affad 23, in subsequent stages this includes numerous aspects of prehistoric settlement in the micro-region of the Affad Basin. Its assumption is to use the potential of the Southern Dongola Reach sites, as well as modern research methods, to provide important data for the modelling of the prehistory of the middle section of the Nile Valley.

First of all, surface reconnaissance of the archaeological landscape was supplemented by the penetration of areas adjacent to the land-belt surveyed by the SDRS (Osypińska and Osypiński 2016a). Several dozen new locations have been recorded, revealing, among other things, the legacy of the penetration of the valley surroundings by groups using handaxes, as well as a number of small sepulchral sites dated to the period of late prehistory.

From the very beginning, the project was accompanied by a team of specialists whose task was to reconstruct the paleogeography of the Affad Basin corresponding to the subsequent periods of human settlement (Fig. 3). In addition to the standard methods of stratifigraphic analysis (including granulometry and magnetic susceptibility



**Fig. 3.** Compilation of the hipsographic plan, results of magnetometric imaging and satellite image with the location of prehistoric sites at the Affad Basin. Measurements and ESRI image: P. Wiktorowicz and R. Ryndziewicz.

measurements) and a suite of dating methods, a magnetic prospection with a fluxgate gradiometer was used to show shifts in the network of river paleochannels – in the context of settlement in the late Pleistocene. Analyses of the contemporary land relief using high resolution measurements of large spaces compiled with satellite images has enabled studies on the human strategies for changing the exploitation of environmental resources.

#### First signs of human occupation (until MIS5)

The oldest part of the Affad Basin landscape is the edge of the upland section closing off the research area from the north. Both currently and during the late Pleistocene, sandstone inselbergs of Mesozoic rocks dominated this area and were the source used for obtaining raw material for making stone tools, namely ferruginous and quartzite sandstones.

Extensive lithic workshops on the tops of inselbergs, including both handaxes and the waste of the flake production methods, are known from both the SDRS research project and the current stage of research. The chronology of these assemblages undoubtedly covers an extremely long time, as this raw material was still being used in very recent times for the production of grinding stones. However, these sites were all surface loci, along with the clusters of handaxes at sites Afd115 and Afd118, indicating penetration of the lower parts of the valley by the oldest groups of hominins. The composition of these assemblages, limited to various-sized handaxes, exclusively suggests a strictly defined site function. Undoubtedly, these were remnants of shortterm visits related to food supplies, although it is impossible to indicate the time of duration of these episodes. Analogous tools were used in this part of Africa by presapient hominins, whose production is attributed to the global Acheulean tradition, as well as by much later traditions – most likely that of early *Homo sapiens* (Nubian Mousterian variety B, or Sangoan). Due to the presence of only handaxes in these small collections, it is much less plausible to assume their later reutilisation (by analogy to the find at the Afd119 site, where a handaxe was used to fasten a much-later shelter pole). Thus, if one assumes a chronological identity for the creation, utilisation and abandonment of tools from Afd115 and Afd118, it should be noted that the soil in which they were originally deposited has been completely eroded by now. The artefacts were collected from the surface of the sandstone bedrock carved by heavy rains flowing down towards the valley, at least since the Middle Holocene (Fig. 4). In the adjacent area, single finds of lithic artefacts of later date (both late Pleistocene and Holocene) were also found.

Although sites of the Jebel Kobkabba type are not known from the Affad Basin, the presence of single sandstone bifacial points are interpreted as a reflection of the reuse of tools from local Early-Middle Stone Age (MSA) sites. One of these tools was found on the surface at location Afd108 (Osypińska and Osypiński 2016a: Fig. 9a). The products of this type were typical for the Lupemban industry and the early Nubian Complex



Fig. 4. Handaxes from Afd115 at the time of discovery. Photo: M. Osypińska.

(Van Peer 2016) and should generally be dated to the beginnings of MIS5. Nevertheless, the original sites dated to this period have not survived up to today. OSL (Optically Stimulated Luminescence) dating of reddish sands directly below coarse gravels from the northern part of the Affad Basin, indicate an MIS5 chronology. The composition and location of c. I m thick gravels indicate the high energy of the river flows during formation and reflect the bottom of the valley directly at the beginning of next stage of downcutting. Unfortunately, the OSL dates of gravels themselves seem unreliable (see Table I marked in red). Attempts to analyse shells of molluscs taken from gravels by 14C has not helped either — The Early Holocene results most probably reflect just the recrystallization stage of calcite (see also: Dal Sasso  $et\,al.$ , 2018). It was only after the occurrence of the incision of the river bed that the sediments of the next stage of aggradation accumulated.

#### Late MSA occupation scatters

The most important sites of the late-MSA from Affad were recorded in the top parts of the alluvial units dated to 56–46 ka. Although the first series of OSL dates (Kalicki and Olszak 2016) suggested a much younger chronology (c. 16 ka), currently available data make it necessary to revise previous estimates. The new series of OSL dates are supported by TL, ESR and, indirectly, radiocarbon dates.

Most of data on the chronology of late-MSA occupation came from site Afd23. Both sediments preceding the settling phase (60.II±8.70; 57.83±9.69), that directly related to it (56.8±4.8; 53.95±8.36) and that even later than the settlement episode (42.53±6.36) were OSL-dated.² In addition, the chronology of this settlement phase was determined by TL (Thermoluminescence) dating of the baked alluvium (46.4±4.0). A similar chronology was indicated by OSL dating of a sediment in which Aurochs remains from site Afd124 occurred (41.7±4.8), although a slight rejuvenation of this result should be assumed due to the shallow depth of the collected sample (about 10–20 cm). Additionally, TL dating of a baked substrate at site Afd134 (56.1±6.8) supports the implication of the 14C result of a shell from this location (>48 ka).³ The dating of 4 teeth samples by the ESR method⁴ from sites Afd23 and Afd24 needs more studies and seems to be a methodological challenge, indicating much older age (78±9 ka up to 160±11 ka!). It should be added that the contemporary age of locations Afd23, Afd105 and Afd111 was suggested by the results of previous analyses conducted by a laboratory in Kielce, Poland.

One of the most important assets of the MSA sites from the Affad Basin is their contemporaneity and simultaneous functional differentiation. In addition to the sites where remnants of light wooden constructions and campfires have survived (Afd23 – Osypiński *et al.*, 2016; Afd24 – Fig. 5), there were loci without such elements, though undoubtedly also serving as encampments (an interpretation that the composition of the stone and bone inventories supports) – e.g., sites Afd111, Afd131. In turn, analogous sites located in slightly higher terrain, namely Afd120 and Afd122, have undergone far-reaching erosion. A completely different category of sites was dominated by organic remains that mark temporary sites linked with episodes of food procurement. In addition to the classic examples of killing/butchering sites (Afd124, Afd110, Afd105), loci at which there were exclusively fish remains (Afd113, Afd112) or molluscs shells (Afd134) were also found. Further differences between the late-Pleistocene camp-sites were revealed by the analysis of the composition of the stone and bone finds assemblages. Assemblages dominated by chert artefacts (e.g., Afd23, Afd24) occurred in the zone slightly further from the edge of the valley, in contrast to those in which ferruginous sandstone was dominant (e.g., Afd111, Afd131). Access to pebbles exposed by the river seemed to be the main reason for settling site Afd23. Due to numerous refits, it was found that not only producing tools of this raw material took place, but also the learning of rock processing (Osypiński and Osypińska 2016). The composition of fauna

The new series of OSL and TL samples were analysed in UMCS laboratory in Lublin (Dr Karol Standzikowski).

<sup>3</sup> AMS 14C datings were performed in the radiocarbon laboratory in Poznan (Prof. Tomasz Goslar).

ESR method datings were performed in the Williams College laboratory (Dr Anne Skinner) but still require more studies.



**Fig. 5.** Postholes (relics of light wooden constructions) unveiled at the Afd24 site. Compilation of photos and drawings: P. Osypiński.

from this site indicated a wide range of hunting preferences including both megafauna: hippopotamus (Hippopotamus amphibius); large ruminants, such as aurochs (Bos primigenius) or buffalo (Syncerus caffer), Kob antelopes (Kob sp.), Oribi (Ourebia ourebi), bohor reedbuck (Redunca redunca); as well as small mammals such as grivets (Chlorocebus aetiops), Salt's dik-dik (Madoqua saltiana) and the cane rat (Thryonomys swinderianus). An analogous composition was also noted at the Afd111 site, although the basic raw material for making stone tools there was sandstone. The list of species that was noted at these sites seems to create a very cohesive whole, in ecological terms. All species recorded there inhabit backwaters, marshes, or at least, the close vicinity of bodies of water. Stratigraphic, geomorphological and archeozoological analyses suggest that the Affad Basin was most likely a seasonal hunting area visited during the dry season. It was a time of grouping antelopes, especially Kob, into large herds around the relatively small watering holes remaining after the rainy season. The clear dominance of the remains of this species suggests a certain specialisation in hunting. Both females, males, as well as offspring of close-to-adult size, were hunted. However, we do not have data on the trapping of small calves. On elevated terrain, the small

camps were set up by hunters, while animal carcass (small game) processing zones were organized in the vicinity. Such a model was indicated by two locations identified at site Afd23 (areas NE and S, while area SW was a camp: Osypińska and Osypiński 2016b: Figs. 3, 4, 5).

At loci Afd131 and Afd24, the lists of identified animal species were different. The recorded remains came mainly from mammals and, to a much lesser extent, from fish. An example of well-preserved relationships in terms of spatial and anatomical positioning of remains was site Afd131. In its "central" part, an accumulation of both lithics and numerous clusters of anatomically contiguous skeletal elements were found. These were the remains of a large bovid (most likely aurochs), mainly vertebrae, ribs and fragments of long bones and teeth. The remains of medium-sized antelopes (hartbeest, kob) and gazelles were clearly less frequent. The least numerous remains were those of fish, mainly Claridae being identified. Within a radius of several dozen metres of the zone with the largest concentration of artefacts, smaller clusters or individual bones and teeth were also recorded. They came from animals representing various taxa: rodents equines, giraffes, hippopotamus, ungulates, and canines. Based on the archaeozoological data, it was possible to identify, in the NW part of the Affad Basin, MSA sites with a different hunting model than that already known from the southern and eastern areas. This was indicated by a preference for hunting for large ruminants – mainly aurochs, as well as equines (zebras) and giraffes. At the same time, "less valuable" animals, meaning those more aggressive or very small, were not in the field of hunting interests.

Research in Affad supports the thesis of a high degree of behavioural flexibility among humans during the late Pleistocene. The main factor in shaping their diet, but also selection of raw materials, was their availability – that is, a given group of animals or rocks. The "broad" model present at Affad sites 23 and 111, namely one with a large proportion of medium and small animals, but also with the presence of megafauna, reflects the exploration of a closed environment, such as forest or floodplain. The exploitation of this zone was possible mainly during the dry season (winter), which also suggests free access to chert pebbles. Undoubtedly, the location of site Afd134, where a cluster of baked shells of molluscs was discovered, also had to be exploited at low water levels. The second model corresponds to the exploitation of the environment during the rainy season, at a distance from the flood zone, then inaccessible or too dangerous. Groups of people could then move to areas located a little higher, to the area of the savannah inhabited by large ruminants, namely aurochs, giraffes, larger antelopes. A characteristic feature of the artefacts from these loci was the lack or low use of chert as a raw material for the production of tools. At sites with dominant shares of large ruminant remains, ferruginous sandstone, which was easy to obtain on a plateau approximately 4 km away, was definitely preferred as a raw material. Harvesting fish at site Afd113 also had to take place at the beginning of the rainy season – almost

exclusively fish of one species (*Clarias* sp.) was caught there, with a strictly limited size range, most likely during their spawning season.<sup>5</sup>

An undoubtedly important discovery was the remains of aurochs at several sites (Afd124, Afd131, Afd120). Currently, these are the southernmost loci of this extinct species in Africa and direct evidence of the presence of aurochs in the hunting consciousness of members of late-MSA groups in the middle part of the Nile valley.

#### Early holocene (re-)settlement

The later history of the Affad Basin formation meant a shift to the south of the river bed and the beginning of the ongoing erosion of the upper layers of sites. Although extensive early Holocene sites usually abound in ceramic material, this only appears on the modern surface. Clusters of surface artefacts suggested the original location of larger cut features, namely storage pits, the fills of which had concerntrated artefactual material (Fig. 6). Only at site Afd69 were there still preserved the lower parts of such features (Fig. 7). The remains of fish and wild fauna (the jaws of hyenas), as well as a rich set of stone artefacts (mainly made of quartz) and potsherds, were found in their fills.

Considering the positive results of the radiocarbon dating of potsherds tempered with an organic admixture from Multaga, several fragments of such material from Affad were also selected for analyses. The obtained results (Afd125 =  $7460\pm40$  BP: 6416-6241 cal BC [95.4%]; Afd128 = 7880±40 BP: 6842-6636 cal BC [85.3%]; Afd121/1 = 7800±50 BP: 6767–6496 cal BC [95.4%]; Afd121/2 = 7910±50 BP: 6863–6649 cal BC [65.7%]) correlate with those from the opposite bank of the river.

#### Neolithic nomad remnants

Neolithic burials recorded quite numerously in the Affad Basin area also corresponded to the finds from the opposite bank of the Nile and were characterized by large dispersion. Their state of preservation (exposure of the skeletons originally deposited in pits by erosion of the substrates – Fig. 8) suggests that the original number of burials could have been higher, although it certainly did not match the cemeteries known from the areas adjacent to the north (R12, Kadruka) and located in the upper reaches of the Nile (Kadada, Kadero). Radiocarbon dating of the burial equipment allowed one to date the sepulchral activity of shepherd groups to between 6030±40 BP: 5034-4829 cal BC [94.3%] (Afd119) and 5730±40 BP: 4226-3930 cal BC [95.4%] (Afd130). A unique feature of one of the cemeteries, namely Afd130, was the coexistence of human and animal burials (cattle and small ruminants). Additionally, at site Afd69 (C/VII/51) the occurrence of a series of small clusters of bovine bones in the vicinity of human burials was recorded. They provided unique data on the morphology of domesticated

Ichtyological analysis performed by Dr Veerle Linseele.



**Fig. 6.** Early Holocene potsherds cluster (eroded fill of a cut feature) – Afd125. Photo: P. Osypiński.



Fig. 7. Section of the early-Holocene storage pit at Afd69 C/VII/91. Photo: P. Osypiński.



**Fig. 8.** Eroded Neolithic burial recorded on the present day surface – Afd69 B/VIII/52 gr 1 (digital reconstruction of the original position of skeleton in gray). Photo: M. Chłodnicki.

animals from this period. Preliminary results of lipid analyses from Neolithic vessels indicated the dairy use of ruminants<sup>6</sup> (most likely cattle). This indication is also probably supported by the finding of fragments of strainer vessels from Afd69, linked to the production of cheese. Naturally, although this record does not indicate a breeding model oriented solely on the use of non-meat products, it is important proxy data for studies on the evolution of people's adaptation to the changing sub-Saharan Africa environment. Analysis of Strontium isotopes in the dental enamel of both humans and Neolithic animals<sup>7</sup> revealed a wide range of indications, pointing the local values for shepherds' groups that buried their dead in the studied area. On the other hand, the comparison of these data with the indications from Pleistocene samples shows the transformation of the environment (desertification) of the Affad Basin over fifty millennia.

<sup>&</sup>lt;sup>6</sup> The analysis was performed in the laboratory of the Organic Geochemistry Unit, School of Chemistry, University of Bristol (Dr Julie Dunne).

The analysis was performed in the isotopic laboratory of the A. Mickiewicz University in Poznan (Prof. Zdzisław Bełka).

#### LOSS OF THE PREHISTORIC HERITAGE OF THE MIDDLE PART OF THE NILE VALLEY – THE EXAMPLE OF THE AFFAD BASIN

Just two decades of research in northern Sudan has allowed one to observe the gigantic scale of destruction of prehistoric sites. These unusually discreet elements of the archaeological landscape recorded outside the area of direct interest of the local farming population, have not been threatened for a long time. The situation has changed dramatically since the construction of a dam at the Fourth Cataract and general electrification of the Northern Province (Shimaliyah). The rescue operation in Multaga in 2003 preceded the construction of new settlements and fields for the population of the area to be flooded – these sites ceased to exist several months after the completion of archaeological works. In 2009, the construction of the Debba bridge and the road on the right bank of the river between Karima and Nawa, that passes just a few hundred metres south of site Afd23, were completed. The construction process has led to the destruction of at least several sites marked during the SDRS in the Affad district. Finally, in 2016, on the right bank, agricultural projects sponsored by investors from the Persian Gulf led to the destruction of most of the archaeological sites located on the Nile terraces. Using heavy excavators, water supply channels for irrigation devices of several hundred metres in diameter have been created. Directly before the start of cultivation, not only was dune sand removed, but also the top layer of the ground, containing remnants of prehistoric settlement. Ad hoc attempts to mark the most important sites of the PalaeoAffad project proved to be pointless. As these prehistoric sites did not contain such permanent and clear elements as architecture, it was extremely difficult to convince the local community of the need to protect them.

It is hard to not to perceive the research conducted in Affad – or even wider – in Southern Dongola Reach, as invaluable for documenting an archaeological landscape which no longer exists. It seems that we are losing more and more opportunities to get answers to many important questions, the importance of which extends beyond the narrow space of the Southern Dongola Reach. These include both the role of the middle section of the Nile valley, considered as a key migration corridor during the period when early members of our species left Africa, and the subject of the extremely late persistence of archaic Levallois lithic traditions until the end of Pleistocene. We are losing also the opportunity to obtain valuable data on the early stages of cattle domestication in Africa, as well as the sources of the mosaic nature of the so-called cattle centred behaviour cultures, whose past we may observe even today in the area of sub-Saharan Africa.

#### REFERENCES

- Clark, G. 1969. World Prehistory: A New Synthesis. Cambridge, Cambridge University Press.
- Dal Sasso, G., Zerboni, A., Maritan, L., Angelini, I., Compostella, C., Usai, D. and Artioli, G. 2018. Radiocarbon dating reveals the timing of formation and development of pedogenic calcium carbonate concretions in Central Sudan during the Holocene. *Geochimica et Cosmochimica Acta* 238: 16–35.
- de Heinzelin, J. 1968. Survey in the Debba-Korti Area. Kush 15: 59-69.
- Garcea, E. A. 2003. Palaeolithic sites at El-Multaga. Nyame Akuma 59: 62-65.
- Gatto, M. C. 2006. The Most Ancient Pottery from the Dongola Reach (Northern Sudan): New Data from the SFDAS Survey Related to the Construction of the Merowe Dam. *Archéologie du Nil Moyen* 10: 73–86.
- Geus, F. and Lecointe, Y. 2003. Survey and Excavation at el-Multaga, a Resettlement Area Related to the Construction of the Merowe Dam: Preliminary Results. *Sudan & Nubia* 7: 33–40.
- Hays, T. R. 1971a. The Karmakol Industry: Part of the "Khartoum Horizon-Style". In J. L. Shiner (ed.), The Prehistory and Geology of Northern Sudan, vol. 1, 84–153. Washington. Report of the National Science Foundation GS 1192.
- Hays, T. R. 1971b. The Tegris Industry. In J. L. Shiner (ed.), *The Prehistory and Geology of Northern Sudan*, vol. 1, 154–186. Washington, Report of the National Science Foundation GS 1192.
- Kalicki, T. and Olszak, I. 2016. Supplementary materials for: Osypiński, P., Morley, M., Osypińska, M. and Kotarba-Morley, A. 2016. Affad 23: settlement structures and palaeoenvironments in the Terminal Pleistocene of the Middle Nile Valley, Sudan. *Antiquity* 90(352), available at: https://static.cambridge.org/content/id/urn:cambridge.org:id:article:S0003598X16001101/resource/name/S0003598X16001101sup001.pdf
- Kobusiewicz, M. and Kabaciński, J. 1996. Jebel Kobkabba: a Middle Palaeolithic site in Sudanese Nubia. In L. Krzyżaniak, K. Kroeper and M. Kobusiewicz (eds), *Interregional Contacts in the Latter Prehistory of Northeastern Africa*, 355–375. Poznań, Poznan Archaeological Museum.
- Marks, A. E. 1968. The Mousterian Industries of Nubia. In F. Wendorf (ed.), *Prehistory of Nubia*, 194–314. Dallas, Fort Burgwin Research Center and Southern Methodist University Press.
- Marks, A. and Ferring, C. R. 1971. The Karat Group: an early Ceramic Occupation of the Dongola Reach, Sudan. In J. L. Shiner (ed.), *The Prehistory and Geology of Northern Sudan, vol. 1*, 187–275. Washington. Report of the National Science Foundation GS 1192.
- Marks, A., Hays, T. and de Heinzelin, J. 1968. Preliminary Report of the Southern Methodist University Expedition in the Dongola Reach. *Kush* 15: 165–192.
- Osypińska, M. and Osypiński, P. 2016a. Lavallois Tradition Epigones in the Middle Nile Valley: Survey in the Affad Basin. *Polish Archaeology in the Mediterranean* 24(1): 601–626.
- Osypinska, M. and Osypinski, P. 2016b. Animal Exploitation and Behaviour of the Latest Middle Stone Age Societies in the Middle Nile Valley: Archaeozoological and Taphonomic Analysis of Late Pleistocene Fauna from the Affad Basin, Sudan. *African Archaeological Review* 33(2): 107–127.
- Osypiński, P. 2003. Southern Dongola Reach in Prehistory. In B. T. Żurawski (ed.), *Survey and Excavations between Old Dongola and Ez-Zuma*, 463–467. Warszawa.
- Osypiński, P., Morley, M., Osypińska, M. and Kotarba-Morley, A. 2016. Affad 23: settlement structures and palaeoenvironments in the Terminal Pleistocene of the Middle Nile Valley, Sudan. *Antiquity* 90(352): 894–913.

- Osypiński, P. and Osypińska, M. 2016. Optimal Adjustment or cultural backwardness? New data on the latest Leallois industries in the Nile Valley. *Quaternary International* 408 (Part B): 90–105.
- Peressinotto, D., Schmitt, A., Lecointe, Y., Pouriel, R. and Geus, F. 2004. Neolithic nomads at El Multaga, Upper Nubia, Sudan. *Antiquity* 78(299): 54–60.
- Salvatori, S. and Usai, D. (eds). 2008. *A Neolithic Cemetery in the Northern Dongola Reach: Excavation at Site R12*. Oxford, Sudan Archaeological Research Society Publication Number 16. British Archaeological Reports International Series 1814.
- Shiner, J. L. 1971. El Melik Group. In J. L. Shiner (ed.), *The Prehistory and Geology of Northern Sudan*, vol. 1, 276–290. Washington, Report of the National Science Foundation GS 1192.
- Van Peer, P. 2016. Technological Systems, Population Dynamics, and Historical Process in the MSA of Northern Africa. In S. C. Jones and B. A. Stewart (eds), Africa from MIS 6-2: Population Dynamics and Paleoenvironments, 147–159. Dordrecht, Springer Science+Business Media.
- Wendorf, F. 1968. *Prehistory of Nubia.* Dallas, Fort Burgwin Research Center and Southern Methodist University Press.
- Wendorf, F. and Schild, R. 1992. The Middle Palaeolithic of North Africa: A status Report. In F. Klees and R. Kuper (eds), *New Light on the Northeastern African Past. Current Prehistoric Research*, 39–80. Cologne, Heinrich Barth Institut.
- Williams, M. A. J, Williams, F. M., Duller, G. A. T., Munro, R. N., El Tom, O. A. M., Barrows, T. T., Macklin, M., Woodward, J., Talbot, M. R., Haberlah, D. and Fluin, J. 2010. Late Quaternary floods and droughts in the Nile valley, Sudan: new evidence from optically stimulated luminescence and AMS radiocarbon dating. *Quaternary Science Reviews* 29: 1116–1137.
- Żurawski, B. T. 2003. Survey and Excavations between Old Dongola and Ez-Zuma. Warszawa, Neriton.